## Y Pwyllgor Cynllunio / Planning Committee

## 27/05/2021

## Rhanbarth Y Dwyrain / Area East

**Y Gwasanaethau Cynllyunio - Planning Services** Adran Yr Amgylchedd - Environment Department

Cyngor **Sir Gâr Carmarthenshire** County Council

## Y Pwyllgor Cynllunio Planning Committee

#### Ceisiadau yr argymhellir eu bod yn cael eu cymeradwyo

Applications recommended for approval



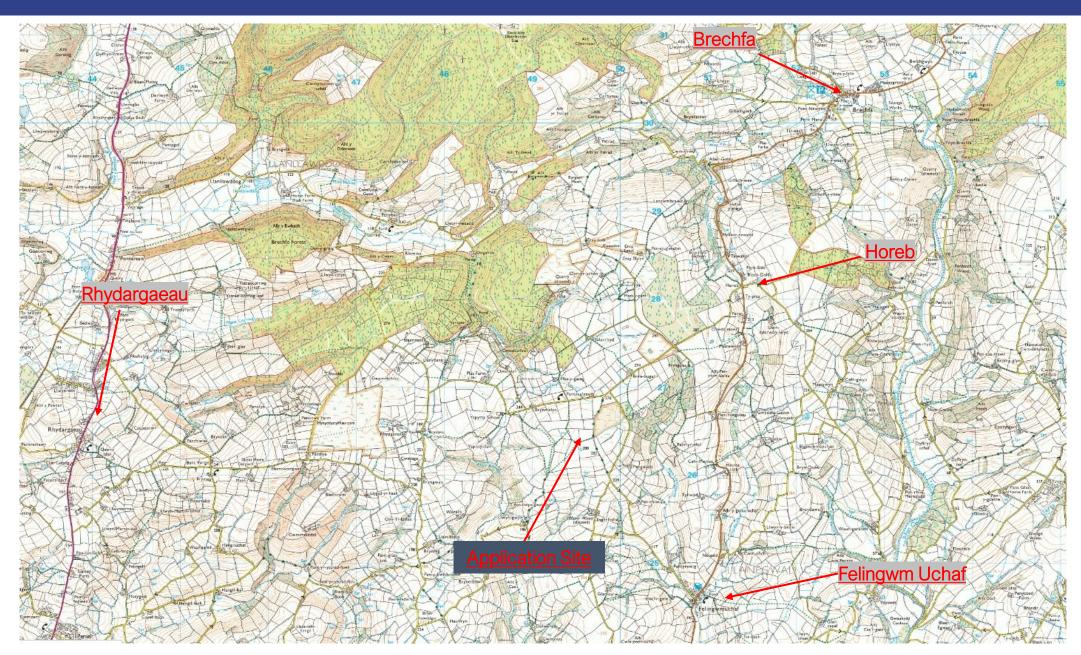
# E/32703

#### **Paul Roberts**

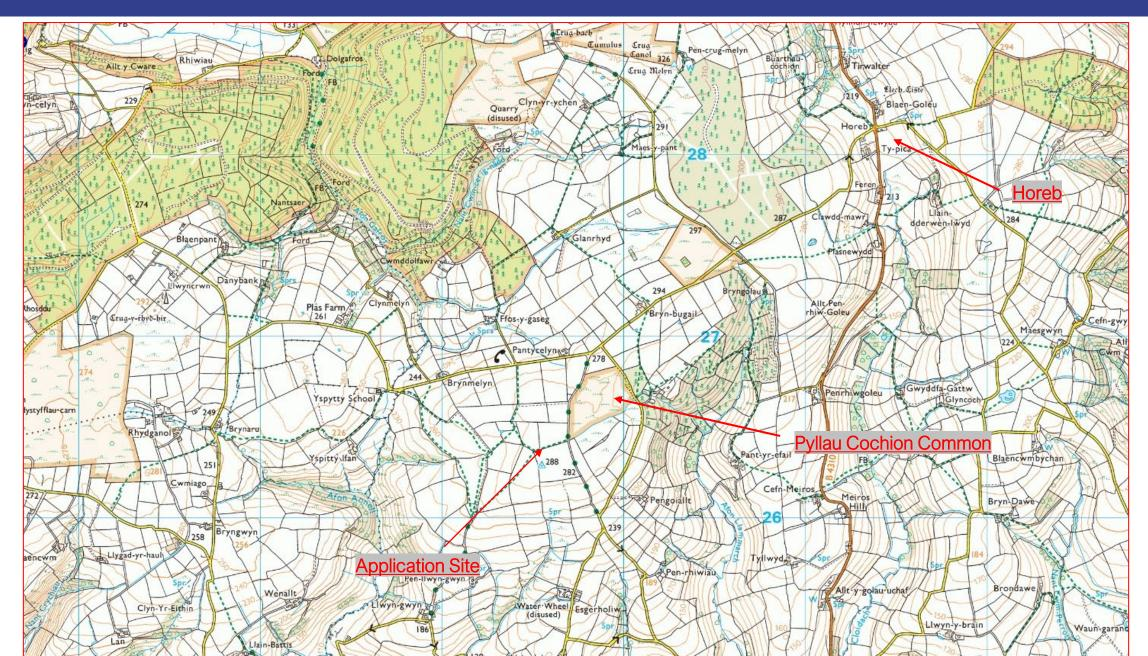
**Y Gwasanaethau Cynllyunio - Planning Services** Adran Yr Amgylchedd - Environment Department

> Cyngor **Sir Gâr Carmarthenshire** County Council

#### E/32703 – Location Plan



#### E/32703 – Location Plan



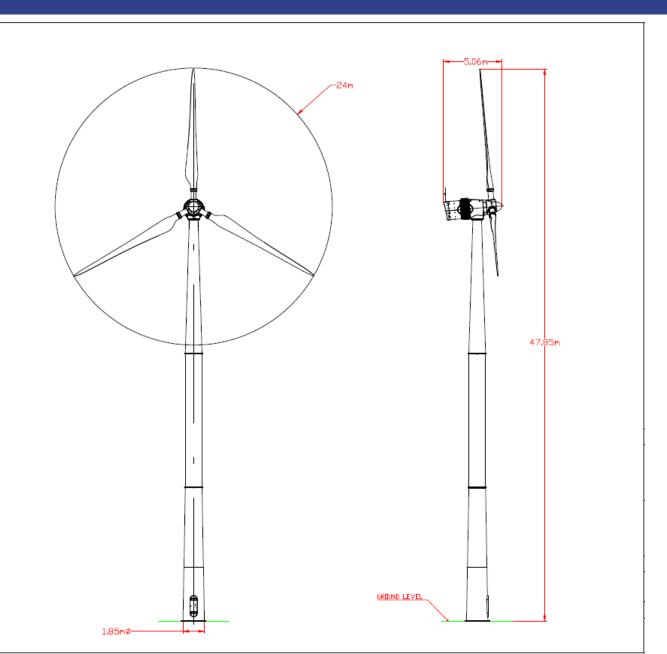
## E/32703 – Aerial Photograph



#### E/32703 – Site Plan

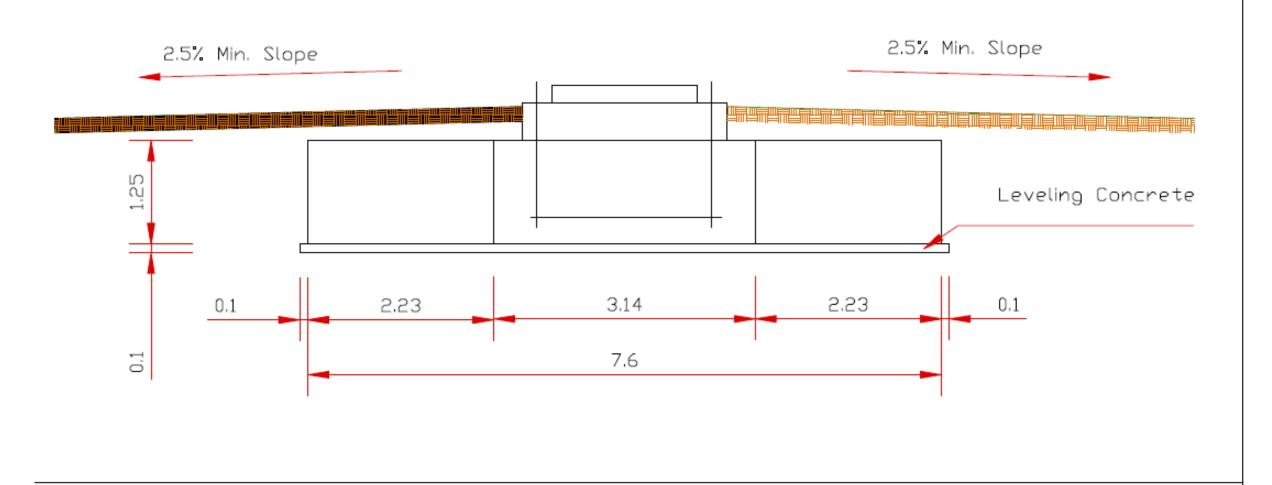


#### E/32703 – Turbine Elevation

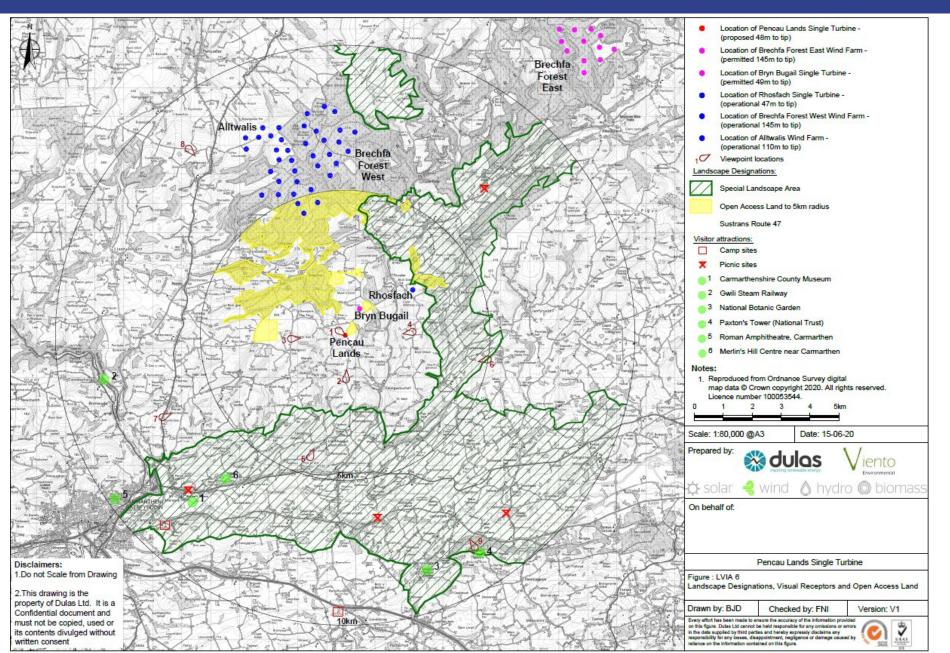


#### E/32703 – Turbine Foundation Elevation

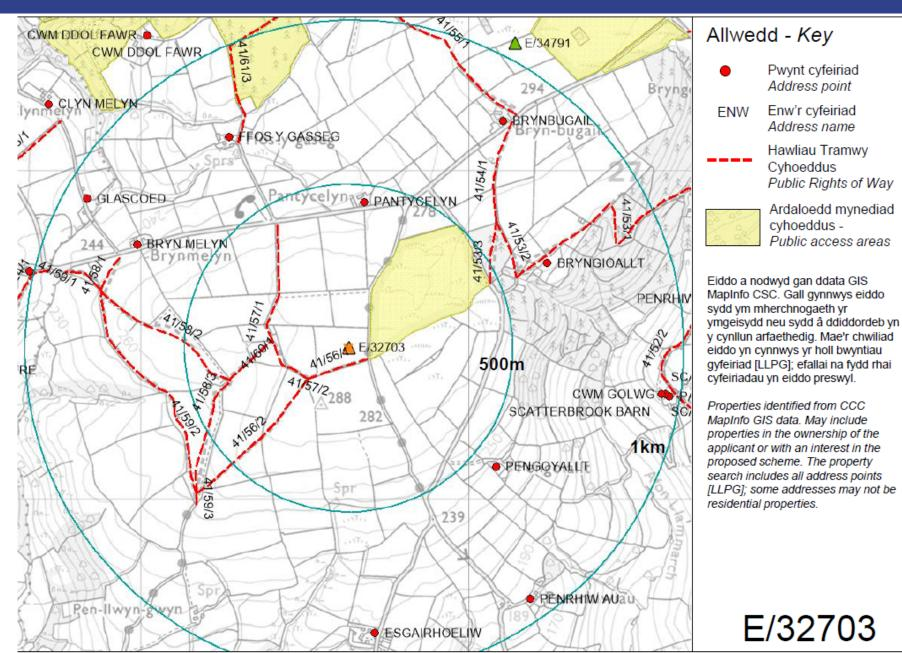
Turbine Foundation Elevation Scale: 1:50




#### E/32703 – Location of Existing Operational & Consented Turbines



#### E/32703 – Location in relation to Residential Properties & Public Footpaths



#### E/32703 – View West across field enclosure from the field entrance



## E/32703 – View North across field enclosure




## E/32703 – View along access track leading to the site from the C1256



## E/32703 – View East across Pyllau Cochion common from the track leading to the site



## E/32703 - Photomontage – View South East from nearby footpath (0.275 KM from Site)






E/32703 officers photomontage/wireframe – view south east and east from footpath (0.275 km from site)




E/32703 officers photomontage view south east and east from footpath (0.275 km from site)

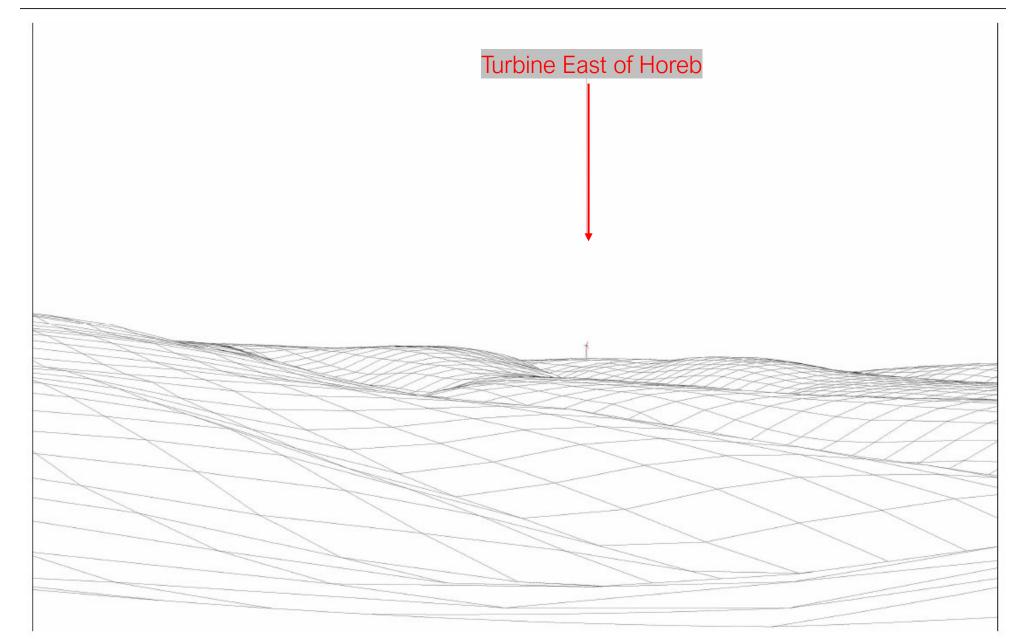
## E/32703 - Wireframe – View North from U2171 (1.5 KM from Site)



## E/32703 – Photomontage – View North from U2171 (1.5 KM from Site)




## E/32703 - Wireframe – View North East from U2171 towards operational turbine East of Horeb (1.5 KM from Site)




# E/32703 – Photomontages – View North East from U2171 towards operational turbine East of Horeb (1.5 KM from Site)



## E/32703 – Wireframe – View East from C1256 (1.8 KM from Site)



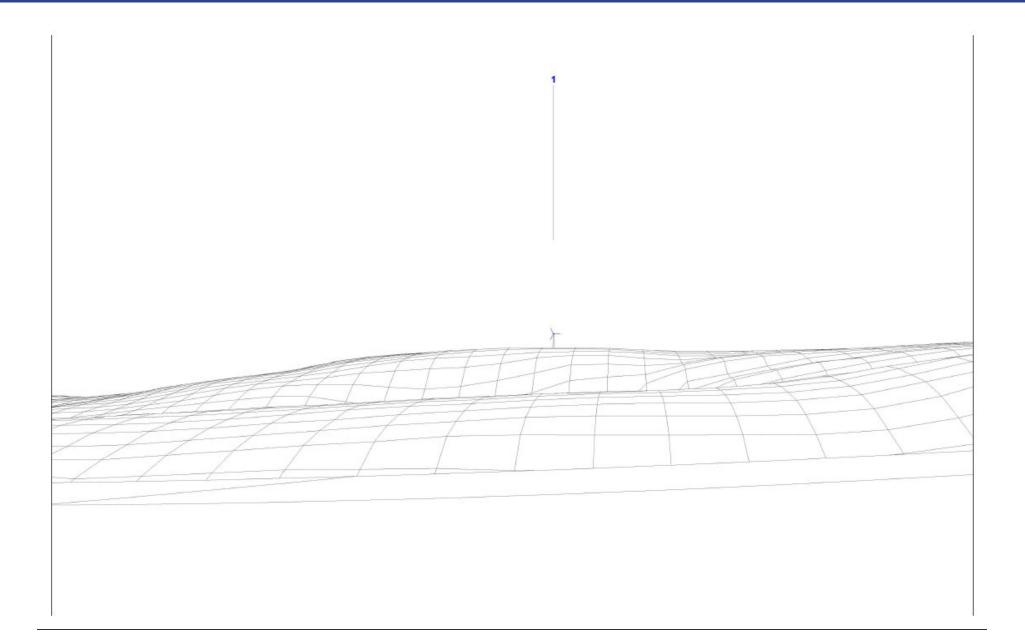
## E/32703 – Photomontage – View East from C1256 (1.8 KM from Site)






#### E/32703 OFFICERS PHOTOMOTAGE/WIREFRAME – VIEW EAST FROM C1256 (1.8 KM FROM SITE)

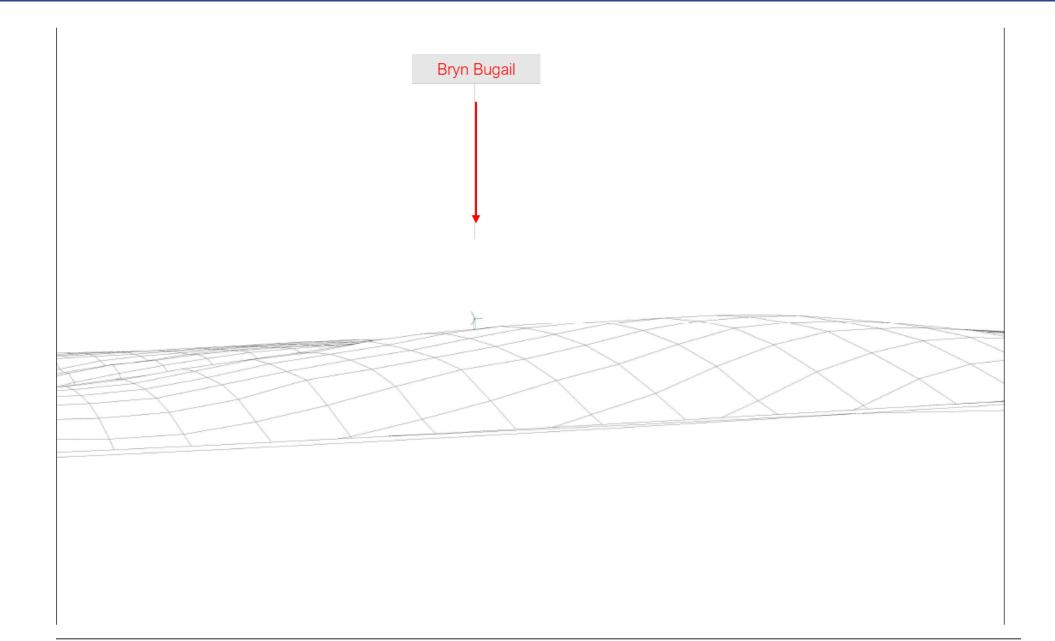
## E/32703 – Wireframe – View West from U4460 (2.37 KM from Site)



## E/32703 – Photomontage – View West from U4460 (2.37 KM from Site)



## E/32703 – Wireframe – View West from U4460 (2.37 KM from Site)



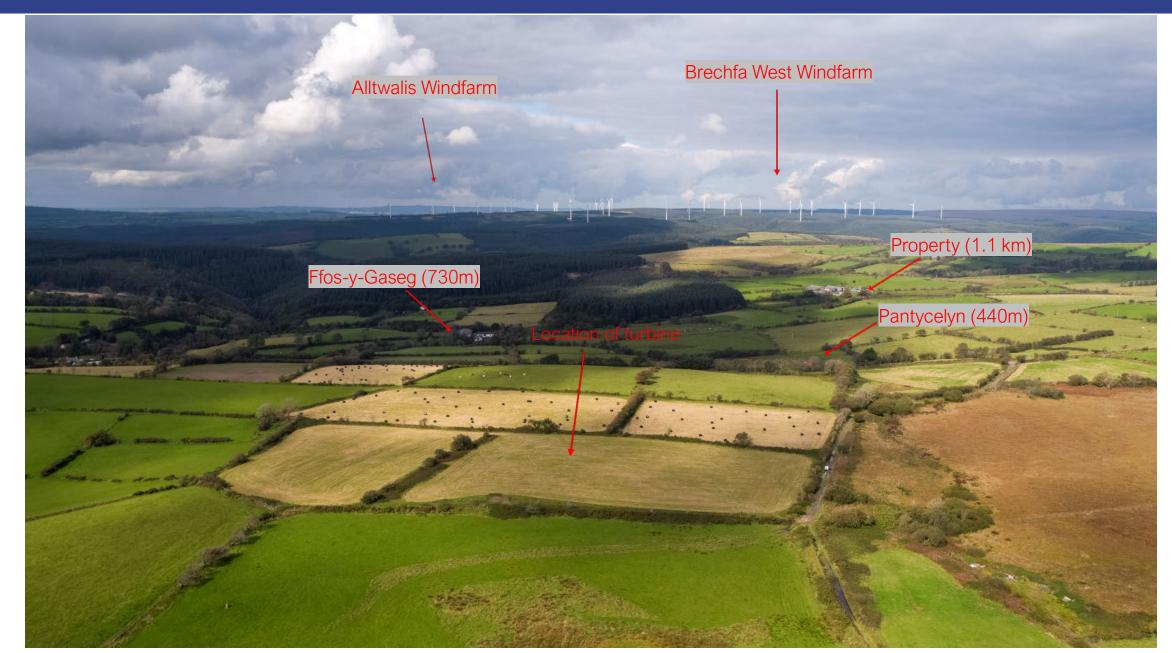
## E/32703 – Drone Photograph – View east towards location of turbine



## E/32703 – Drone Photograph – View south towards location of turbine



#### E/32703 – Drone Photograph – View north towards location of turbine



## E/32703 – Drone Photograph – View west towards location of turbine



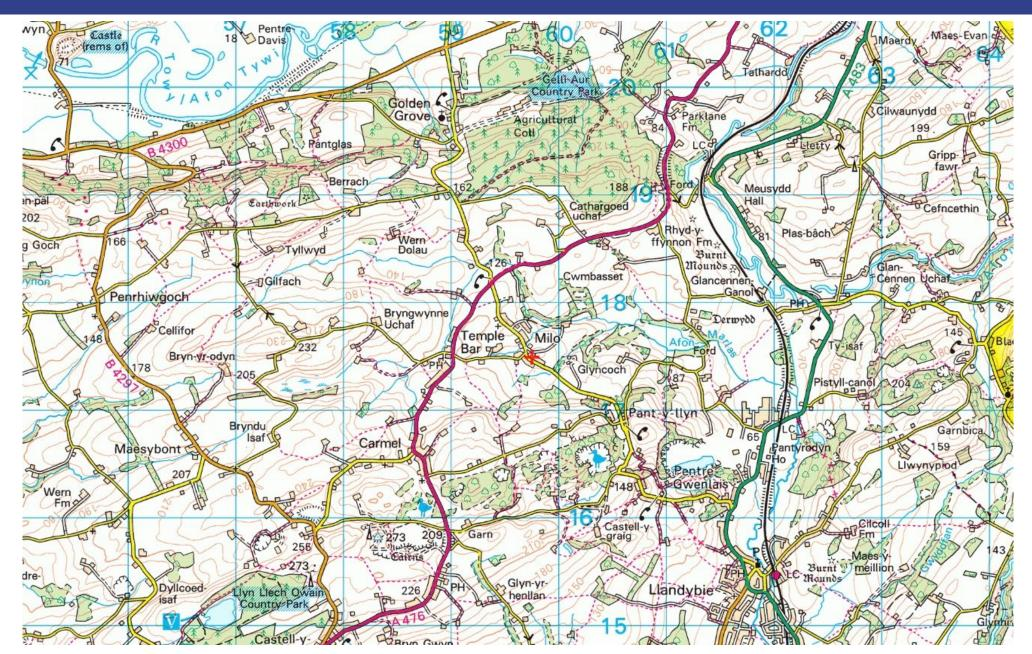
# E/40650

#### **Helen Rice**

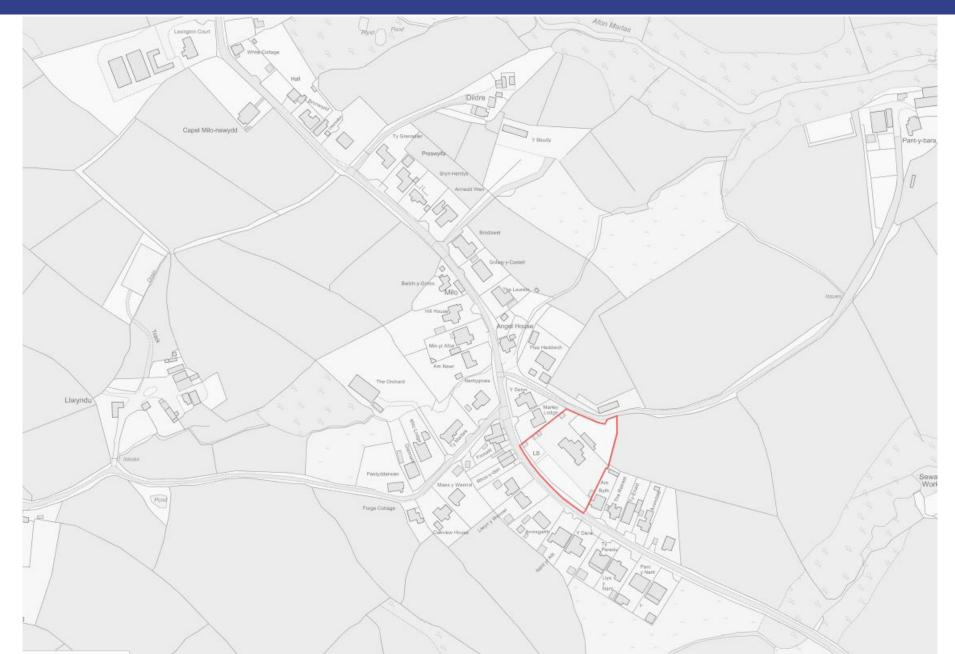
**Y Gwasanaethau Cynllyunio - Planning Services** Adran Yr Amgylchedd - Environment Department

> Cyngor **Sir Gâr Carmarthenshire** County Council

#### E/40650 Location Plan



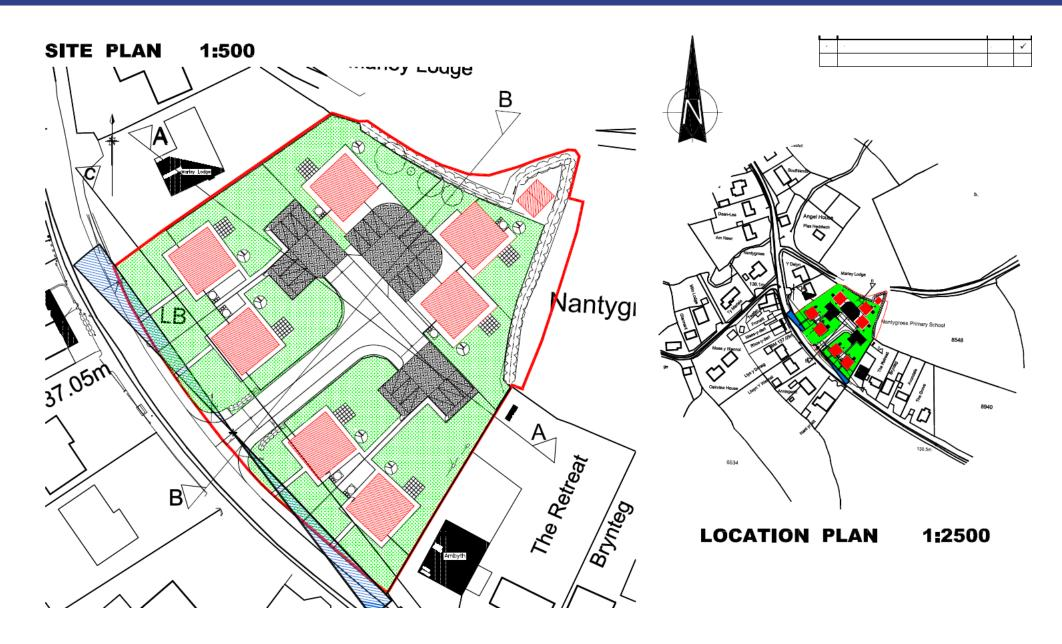
## E/40650 Site Location Plan



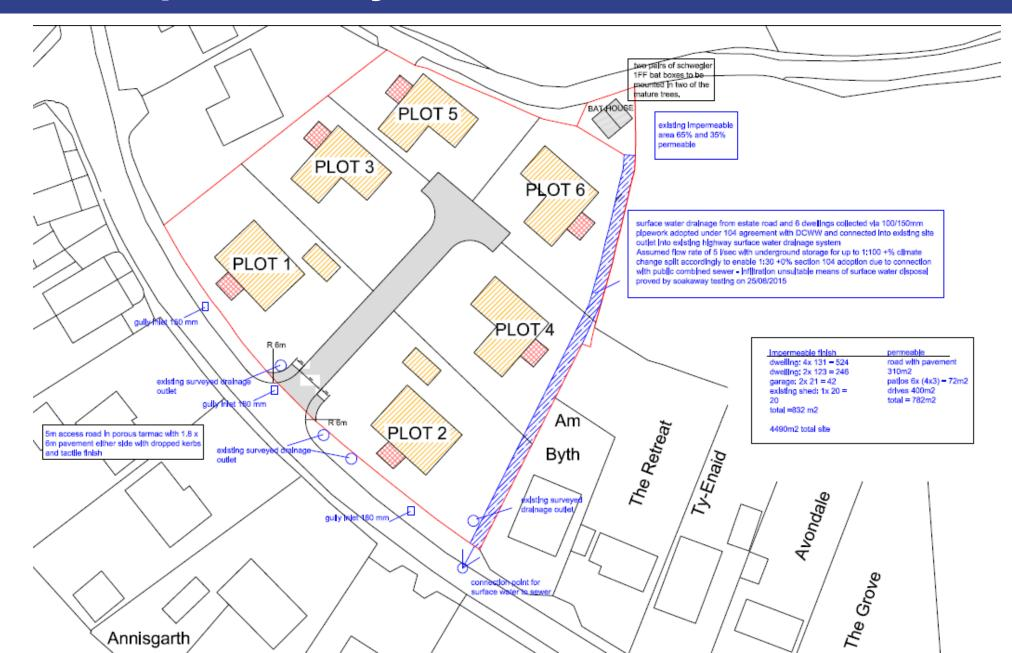
#### E/40650 Site Location Plan and Aerial



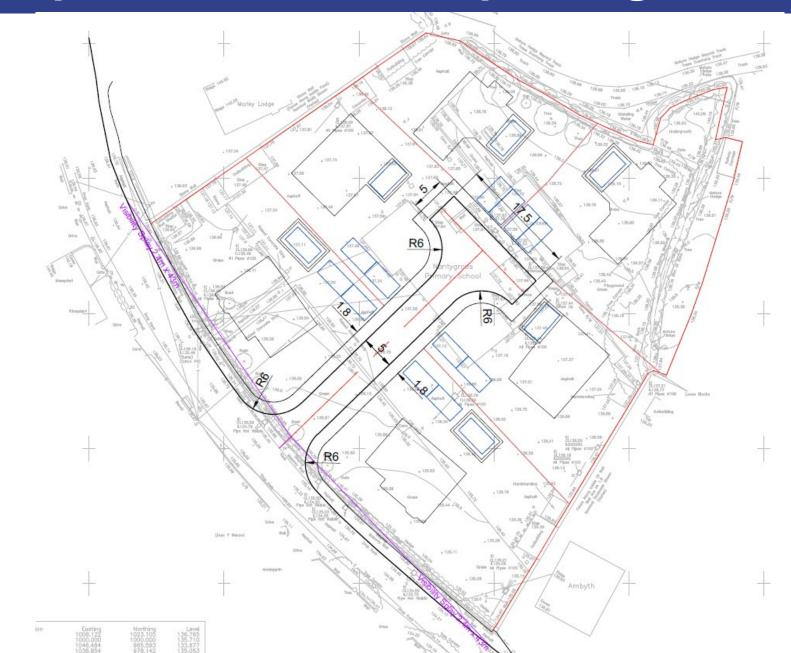
## E/40650 Previously Approved Outline Indicative Layout



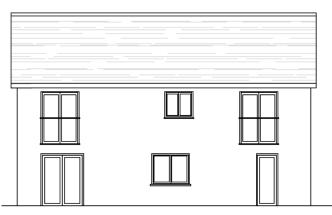
#### E/40650 Proposed Layout



#### E/40650 Proposed access and parking



#### E/40650 Plots 1 & 2

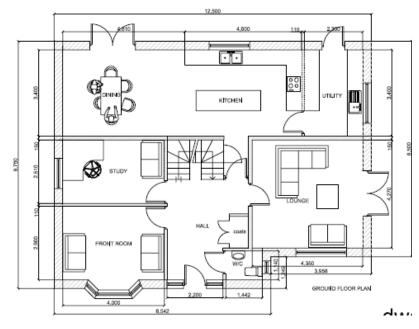


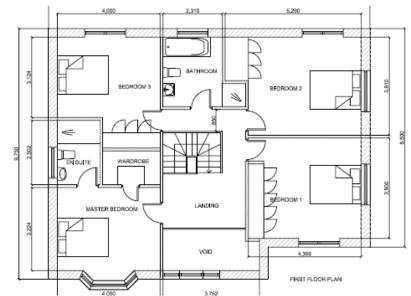


REAR ELEVATION

SIDE ELEVATION



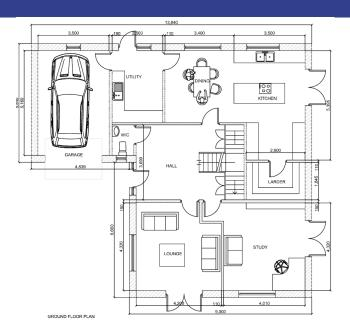




#### E/40650 Plots 3 & 4

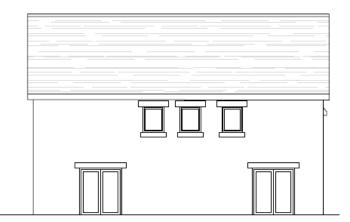


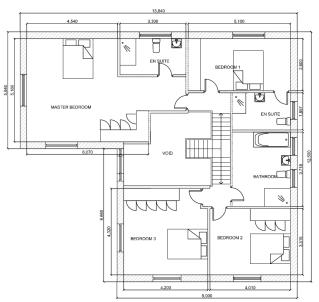




SIDE ELEVATION







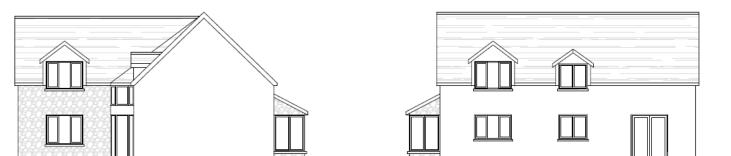
#### E/40650 Plots 5 & 6

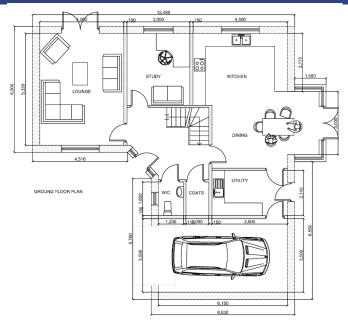


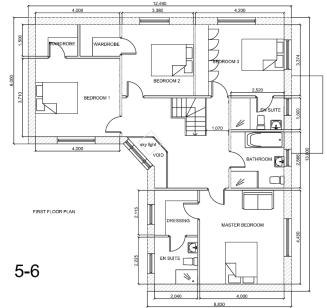
REAR ELEVATION

dwelling 5-6

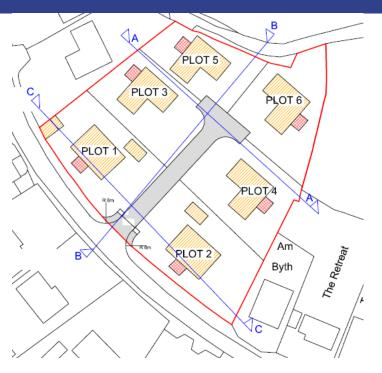
FRONT ELEVATION





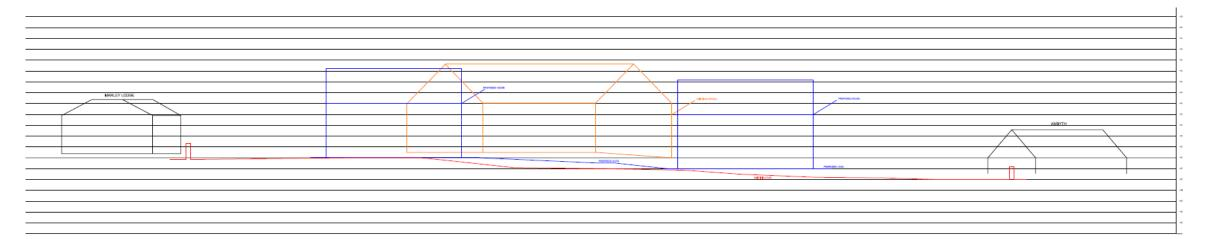


#### E/40650 Cross Sections





SECTION B - B CROSS SECTION THROUGH SITE







































# Diolch Thank you

sirgar.llyw.cymru

carmarthenshire.gov.wales

Cyngor **Sir Gâr** Carmarthenshire County Council